OMB NO. 1024-0018 EXP. 12/31/84

United States Department of the Interior National Park Service

National Register of Historic Places Inventory—Nomination Form

For NPS use only received FEB 2 5 1983 date entered

	s in How to Comp —complete appli			ter Forms		
1. Nam	е					
historic	Deacon Sa	muel La	ne and J	abez Lane	Homestead	
and/or common	The Colle	ctor's	Eye			
2. Loca	tion					
street & number	Portsmout	Portsmouth Avenue				not for publication
city, town	Stratham		vic	vicinity ofeengressional distri		(1st)
state	N.H.	code	33	county	Rockingham	code 015
3. Clas	sificatio	n				
Category district _X_ building(s) structure site object	Ownership public private both Public Acquisiti in process being considXN/A		Accessibl	upied n progress e estricted	Present Use agriculture _X commercial educational entertainment government industrial military	museum park X private residence religious scientific transportation other:
4. Own	er of Pro	pert	У			
name	Grayson K	irtland			287	
street & number	Portsmout					
city, town	Stratham		vi	cinity of	state	New Hampshire
5. Loca	tion of L	.ega	l Des	criptic	on	
courthouse, regis	stry of deeds, etc.	Rocki	ngham Co	unty Cour	thouse/Registry of	Deeds
street & number	an ^N	Hampt	on Road			au hay at 112 ilian
city, town		Exete	r		state	New Hampshire
6. Repr	esentati	ion i	n Exis	sting	Surveys	
title	None			has this pro	pperty been determined e	eligible? yes X no
date					federal sta	ate county loca
depository for su	rvey records					
city, town					state	

7. Description

Condition X excellent good	deteriorated ruins	Check one unaltered X altered	Check one _X_ original site moved date n/a
fair	unexposed		

Describe the present and original (if known) physical appearance

The Deacon Samuel and Jabez Lane Homestead is a four building complex occupying a site bounded by New Hampshire Route 101 and 108 in Stratham, New Hampshire. The sloping site is landscaped by mature shade trees and includes a former mill pond at the north end of the property. The following is a description of the four buildings surviving on the Lane Homestead.

Principal Dwelling, 1807, Federal Style

The principal building of the complex is a two story, five by two bay, Federal style dwelling erected in 1807 by Jabez Lane. The frame structure is sheathed in clapboard and terminates in a hipped roof which is clad in asphalt shingles. North and south roof planes are each punctuated by a parged, brick, interior chimney with straight stacks and triple arch caps. The corners of the building are marked by simple, wooden cornerboards which visually connect the dwelling's molded cornice to a flared, wooden water table. This water table unites the structure with its cut granite foundation.

The principal facade (west) is oriented parallel to New Hampshire Route 108 and includes a center bay, triangular pedimented entrance which is flanked by tapered pilasters. These pilasters terminate in simple capitals supporting a full entablature. The six panel, raised field door is further defined by a five-light transom light.

The dwelling's first story windows have nine light over six light sash enframed by molded surrounds. First story windows are accented by window cornices similar in profile to the main cornice. Windows of the second story resemble those of the first in enframement and sash, but lack cornices. Both first and second story windows are flanked by two-panel blinds.

Adjoining the east (rear) elevation of the principal block is a two story hip-roofed ell slightly lower than the main block. The ell roof is puncuated by a massive, straight stack, brick center chimney. This chimney has been periodically rebuilt as have the chimney stacks of the principal block. The exterior details of the four by two bay, rear ell are similar to those found on the main block.

Notable, original interior features include a full Georgian double pile plan and intact Federal style detailing. Of particular significance is the Federal style, center hall staircase which has a delicate cherry wood balustrade. Ebenezer Clifford, a prominent regional architect, joiner and inventor has been credited with its design.

The first story, northwest chamber retains its original floor stenciling and woodwork. The east wall fireplace mantel of this room includes a dentil cornice supported by panelled pilasters. Fluted moldings frame the overmantel and intersect with an unusual triglyph and medallion ceiling cornice. Both fluted molding and pilaster motifs are repeated at the corners of the chimney breast. The chamber's wall planes are broken by simple molded chair rails. The window surrounds are fitted with paneled interior shutters.

The design treatment of the first floor, southwest chamber is similar to that of the north-west chamber; however, ornamentation is generally simplified, lacking the elaborate carving of the latter. The fireplace mantel of the southwest room includes an intricate double fret cornice which is supported by panelled pilasters. Mantel and simple overmantel motifs are again repeated at the projecting corners of the chimney breast.

National Register of Historic Places Inventory—Nomination Form

For NPS use only received date entered

Continuation sheet

#1 - DESCRIPTION

Item number

Page 2

In contrast to the refined Federal style design characterizing the front chambers, the first floor, southeast chamber incorporates a narrow shelf mantel with a full cornice and robust cyma recta frieze as the visual focus of the chamber. The frieze of this mantel is executed in shallow relief.

Also of architectural interest in the principal block of the dwelling is a parged brick vault built into the eastern face of the north chimney. This vault forms a V in plan and is accessible through a series of three rectangular doors which progressively decrease in size (vault opening measures approximately 12" by 18"). The first vault door is wooden and has a raised panel. Inner vault doors are wrought iron secured by wrought iron strap hinges.

The easternmost first story chamber of the rear ell is finished in feather edged, wooden paneling characteristic of the eighteenth century. The western first story ell chamber has been sympathetically modified to a serviceable kitchen. The massive fireplace in this room retains its early nineteenth century hardware.

The building's second story chambers have original finishes of quality comparable to those found on the first floor. The most elaborate interior finishes are found in the master bedroom fireplace wall (east) which is composed of wooden paneling.

Although the Jabez Lane House survives largely intact and in an excellent state of preservation, minor sympathetic alterations to the original design have been made since its construction in 1807. Alterations include the introduction of a pedimented dormer in the east plane of the main roof. This dormer, added c. 1870, has a window with 6/6 sash. The first story east elevation, center bay entrance was introduced in 1935 and utilized a pre-existing window cornice. The three exterior porches adjoining the south, east and north elevations of the rear ell are also later additions to the building. The south porch, dating c. 1870, is an open, four by one bay structure supported by square piers with turned and fluted mid-sections. These piers rise to a shed roof. The east elevation porch terminates in an engaged hipped roof and is similar in design to the south elevation gallery. The east porch occupies the southernmost bay and incorporates turned balustrades on its north and south elevations. The north elevation porch is a screened, open pier addition added in an intentionally reversible manner in 1979. The north elevation porch occupies the easternmost bays of the elevation and has a shed roof sheathed in corrugated fiberglass.

Interior alterations to the original design of the principal block have been limited to the introduction of necessary services. The interior plan of the first floor ell has been altered from three connecting chambers to two chambers. The original first story ell flooring was replaced with the existing random width flooring in 1940. Interior finishes found in the east first floor ell chamber have been preserved intact.

continued ...

National Register of Historic Places Inventory—Nomination Form

For NPS use only received date entered

Continuation sheet #2 - DESCRIPTION

Item number

Page

Corn House, c. 1800, 1807, Vernacular Style

To the east of the main dwelling is a three by two bay, one and one half story building running east-west. The gable roofed, frame structure is sheathed in clapboard, with narrow cornerboards. A wooden one story, one by one bay, hipped roof extension abutts the northwest corner of the building. The building is supported by a granite rubble foundation which extends one bay beyond the east elevation. Owing to the building's sloping site, the foundation extension rises a full story on the east and north elevations.

The eaves line of the building's principal facade (south) is marked by a simple board cornice which meets beaded rakeboards on the east and west gable ends. The center bay, south facade entrance has contemporary "dutch" door designed with an eight light upper panel. This door has a simple surround and is flanked by two-panel blinds. The windows of the structure have six over six sash with simple board surrounds. They are flanked by two-panel blinds and terminate in single board hoods. The sash is of contemporary design.

The building's interior plan and finishes have been altered to accommodate a single unit dwelling. Upper floor levels have been sealed and are inaccessible; however, the building's original closed stringer stair survives intact.

Shoemaker's Shop, c. 1740, 1807, Vernacular Style

South of the Corn House is a two by one bay (structural) two-story frame building. Currently used as a single unit dwelling, it has a gable roof with rakeboards on the north and south gable ends. The building is clapboarded with narrow corner boards and has a granite rubble foundation.

The principal facade (west) has a simple molded cornice currently obscured by rain gutters. Building access is gained through a first bay (north) entrance located on the west elevation. This entrance includes a four panel door enframed by simple surrounds including a molded architrave. To the north of the entrance is found a twelve light window which projects approximately eighteen inches from the exterior wall plane. The window is hooded by a shallow pent roof supported by handsawn curved C brackets. A similar window, lacking a pent roof, is located on the south elevation. The remaining windows of the dwelling have six over six sash enframed by simple surrounds and protected by single board hoods. The north and east elevation windows are flanked by two panel blinds.

An added straight stack, cinder block chimney is located on the exterior wall of the south elevation. A contemporary wooden deck with a simple, two board balustrade extends to the south of the building.

The interior of the structure has been modified for residential use.

continued ...

4

United States Department of the Interior National Park Service

National Register of Historic Places Inventory—Nomination Form

For NPS use only received date entered

Continuation sheet #3 - DESCRIPTION

Item number

Page

Barn, c. 1850, Vernacular Style

A two and $\frac{1}{2}$ - story, gable-roofed, frame barn located to the east of the above structures is the fourth building contained in the complex. The structure is oriented along a north-south axis and is supported by rubble granite, dry wall foundation. Gable ends have rakeboards.

The principal elevation (south) includes double barn doors constructed of beaded, vertical boards. These doors operate on a pented track which crosses the middle two thirds of the elevation. A seven light transom light framed by simple board surrounds is centrally located above the double barn doors. First and second story windows are double, six light, fixed sash enframed by board surrounds. These windows are contemporary introductions to the building. Six over six sash windows are located on both north and south elevations of the building.

The barn has been sympathetically altered to commercial use. The interior bay divisions have been retained as has the original framing system.

NOTES

1

Jabez Lane "Journal." Entry dated March 1, 1808, as in <u>The Samuel and Jabez Lane Homestead</u>, ed. Amy S.L. Powell (Amherst, Massachusetts: unpublished, 1938) without pagination. For further information concerning Ebenezer Clifford, see: James L. Garvin, "Ebenezer Clifford, Architect and Inventory," <u>Old Time New England LXL</u>, 3-4 (Winter-Spring, 1975), pp. 23-37.

8. Significance

Period prehistoric 1400-1499 1500-1599 1600-1699X 1700-1799 _X 1800-1899 1900-	Areas of Significance—C	community planni conservation economics education engineering exploration/settler	ng landscape architecture law literature military music ment philosophy politics/government	science sculpture social/ humanitarian theater
Specific dates	1740 - 1807	Builder/Architect	Deacon Samuel Lane, Jab	ez Lane

Statement of Significance (in one paragraph)

The Deacon Samuel and Jabez Lane Homestead is an architecturally and industrially significant four-building complex located in the town of Stratham, New Hampshire. The property historically included a leather tanyard, workhouses, dwelling, shoemaker's shop and ancillary buildings. Surviving on the site are a Federal style dwelling built in 1807; a corn house (c. 1800, 1807), historically used for grain storage; a shoemaker's shop (c. 1740, 1807); and a mid-nineteenth century barn. The homestead is architecturally significant as an intact Federal period agricultural and industrial complex for which detailed building records survive and for its association with the remarkable local joiner and inventor Ebenezer Clifford who constructed the main stairway of the house. In addition to retaining architectural and site integrity, the Lane Homestead is significant in the industrial history of Stratham as the site of the Lane Tanyard and shoemaker's shop which were active in the late eighteenth and early nineteenth centuries. The latter is a rare surviving example of the numerous small family businesses of the period from which sprang the New England industrialization of shoemaking in the nineteenth century.

The Lane Homestead is notable for its site integrity and cohesive architectural design. Surviving structures are documented by an unusually complete primary source record relating to their construction. The bulk of this record is in the form of personal journals kept by Deacon Lane, and later, by his son, Jabez. These journals record the physical evolution of the site and events affecting its historical context.

Samuel Lane was born in Hampton, New Hampshire, on October 6, 1718. His early education included training as a farmer, leather tanner and land surveyor. In later years, Lane supported himself by tanning and surveying. On February 19, 1741, he purchased approximately two acres of land from Col. Wiggin in Stratham, New Hampshire. This parcel, located "... in the North side of his (Wiggin's) Saw Mill Pond ..." formed the nucleus of Lane's Stratham land holdings. In March of 1741, Lane negotiated the construction of a house frame measuring 26'-0" by 29'-0" with Daniel Moore and his son, William, of Stratham. Cellar excavation, revealing high water table, lead to the abandonment of the initial site. Lane subsequently secured an adjoining acre more suitable to construction from Joseph Moore in May, 1741. This adjoining acre included a "... brook for a Tanyard."

Between June 16, 1741 and January, 1742, construction of the Samuel Lane House was completed. Journal references to the structure indicate a one and one half or two story frame building sheathed in clapboard with a wood shingle roof. The construction sequence of the building suggests that the structure included exterior end chimneys built from site-fired brick laid in lime mortar.

A western extension, housing a shoemaker's shop, was added to the Samuel Lane House in November, 1742. This addition utilized the western chimney of the dwelling.

9. Major Bibliographical References

See Continuation Sheet #7; page 1.

10. Geo	graphical Data	noiteachs griteanighs	1
	ed property 5.04 Newmarket, NH (taken at center point c	of property)	Quadrangle scale 1:24000
A 119 3 413 Zone Easting	8 ₁₂₁₀ 4 ₁₇ 6 ₁ 4 ₉ 10 ₁₀ Northing	B Zo	ne Easting Northing
C		D F H	
See Continuat:	description and justification town of Stratham, New ion Sheet #8; page 2 for d counties for properties ove	Hampshire.	
state n/a	code	county	code
state n/a	code	county	code
11. Forn	Prepared By		
name/title	Compiled by Kathryn M Researched by Margery		
organization	Rockingham Planning C	ommission	date August 9, 1982
street & number	One Water Street		telephone 603-778-0885
city or town	Exeter		state New Hampshire 03833
12. Stat	e Historic Pres	ervatio	n Officer Certification
	ficance of this property within the national X state	local	
665), I hereby nomir according to the cri	nate this property for inclusion in teria and procedures set forth by	the National Reg	Historic Preservation Act of 1966 (Public Law 89–ister and certify that it has been evaluated k Service.
	rvation Officer signature	Pos & Foonomi	a Development
	Historic Preservation Of		date February 8, 1983
For NPS use on I hereby certif	ly y that this property is included in La MC Clellas	the National Reg	ister 4/8/83
Keeper of the N	ational Register	1	
Attest:			date
Chief of Dowinter			

National Register of Historic Places Inventory—Nomination Form

For NPS use only received date entered

Continuation sheet

#4 - SIGNIFICANCE

Item number

8

Page 2

Site improvements completed under Samuel Lane's direction included the construction of a "bark house" (July, 1741), installation of two stone-lined wells (November, 1742; October, 1758), erection of two workhouses in the Tanyard (April, 1750; October, 1758), construction of a barn (c. 1750), and subsequent additions (May, 1761; May, 1782), and erection of a shed (May, 1782).

Title to the Lane Homestead passed to Jabez Lane (1760-1810) following the elder Lane's death on December 29, 1806. Jabez, who had worked as a tanner with his father from c. 1780, continued the operation of the tanyard. He also launched a major building compaign from 1807 to 1808 which resulted in the construction of the present Federal style principal dwelling as well as major alterations to the pre-existing service buildings. The Samuel Lane House was subsequently dismantled in April of 1807, and replaced by the existing Federal style dwelling. Jabez Lane maintained both a journal and detailed business records through the period of major construction. Three of the four surviving structures can be documented as constructed or substantially modified during the period 1807-1808. Through journal entries and related business receipts it is possible to accurately reconstruct the sequence of building construction, the sources of materials and the artisans involved. The intact quality of the complex, particularly the main house, presents a tangible record of construction techniques and period design which can be directly credited to local craftsmen.

In January of 1807, preparation for the construction of the Jabez Lane House was begun. In that month, framing timber was cut and the quarrying of grainte foundation stone negotiated. A journal entry, dated February 4, 1807, records that Lane traveled to Portsmouth to pick up house plans. The source of these plans is not indentified, nor have receipts indicating their source or cost survived. (A journal entry, dated January 22, 1807, records 75 shillings "to drawing house plan and viewing old house.")

Ebenezer Clifford, a noted regional designer and inventor, is a possible source of the dwelling's plans. Clifford is known to have been actively involved in the construction of the building. A letter bewteen Jabez Lane and Benjamin Mathes of Durham concerning the quarrying requirements for underpinning stone (February 3, 1807) indicates that Clifford was involved with the building from the outset. Journal references for March, 1808, cite Clifford as responsible for the design of the structure's main stair which was completed after the basic structure was erected and in active use. References to Clifford have not been uncovered, however, for the period of major construction. The Jabez Lane House was occupied by October, 1807, and interior work continued through May, 1808.

While the main house was under construction, work was also progressing on two other surviving structures, historically known as the corn house and the shoemaker's shop. Identification of these buildings is found in Amy S.L. Lane's unpublished history, The Samuel and Jabez Lane Homestead and confirmed by Mrs. James L. Tapley, a Lane descendant who resided in the Lane House between 1942 and 1944.

continued ...

National Register of Historic Places Inventory—Nomination Form

For NPS use only received date entered

Continuation sheet

#5 - SIGNIFICANCE

Item number

8

Page

3

The corn house, a one and one half story building sited to the east of the main house, was substantially enlarged from an existing structure. Improvements to the building included the addition of framing below the sill level, the introduction of foundation stone, sheathing of the gable end, the introduction of an interior stair and the addition of windows. The corn house historically housed a basement hog pen, and first and second story storage areas used for grain. The single bay, hipped roof shed appended to the northwest corner of the building served as an outhouse. A one story, gable roofed, frame structure known as the chaise house adjoined the corn house to the east. The chaise house was moved to the site and is no longer extant.

The shoemaker's shop, erected by Samuel Lane in 1742, was moved to its present location southeast of the main house on March 25, 1807. Improvements to the building undertaken by Jabez Lane included interior plastering and the laying of hearths. The first story of this building was converted to a garage in the early twentieth century and now serves as a dwelling.

The final structure included in the complex is a barn located to the east of the main house. The size, plan and construction of this building suggest mid-nineteenth century construction. The building, actively used as a barn into the second quarter of the twentieth century, was converted to commercial use c. 1975. The significance of this site to the industrial history of the town of Stratham lies in its association with local tanners and shoemakers, Samuel and Jabez Lane. The property historically included the Lane tanyard which was active through the late eighteenth and early nineteenth centuries. Lane records indicate that shoes produced on the site were primarily marketed in Portsmouth, New Hampshire. Surviving from the Lanes' two-stage production process (tanning, shoemaking) is the vernacular style building which housed the shoemaker's shop.

NOTES

¹Samuel Lane, A Journal for the Years 1739-1803, ed. Charles Lane Hanson (Concord, New Hampshire: New Hampshire Historical Society, 1937), p. 25.

²Ibid., p. 26.

 $³_{\text{Ibid.}}$

⁴Ibid., p. 30.

⁵Ibid., p. 51. Entry for October, 1780, is the first to specify Jabez as working as a tanner with his farther, Samuel.

⁶ Jabez Lane. "Journal" as in <u>The Samuel and Jabez Lane Homestead</u>, ed. Amy S.L. Powell (Amherst, Massachusetts: unpublished, 1938) without pagination. Unless otherwise noted, Journal references are found in above.

⁷Jabez Lane, "Journal".

National Register of Historic Places Inventory—Nomination Form

For NPS use only received date entered

Continuation sheet

#6 - SIGNIFICANCE

Item number

8

Page

e 4

 $^{^{8}}$ Tbid., Entries dated April, 1807 through August, 1807.

⁹Letter of March 15, 1982 from Mrs. James L. Tapley, 7007 Beekwood Drive, Chevy Chase, Maryland to Mrs. Margery Brooke, River Road, Newfields, New Hampshire.

¹⁰ Jabez Lane, "Journal" Entries dated April 1807 through August, 1807.

¹¹Samuel Lane, <u>A Journal for the Years 1739-1803</u>, ed., Charles Lane Hanson, Jabez Lane "Journal".

National Register of Historic Places Inventory—Nomination Form

For NPS use only received date entered

MAJOR BIBLIOGRAPHICAL

Continuation sheet #7 - REFERENCES

Item number

9

Page 1

- Garvin, James L., "Ebenezer Clifford, Architect and Inventor", Old Time New England, LXL, 3-4 (Winter Spring, 1975) pp. 23-34.
- Lane, Jabez, "Journal" in The Deacon Samuel and Jabez Lane Homestead, ed. Amy S.L. Powell (Amherst, Massachusetts: unpublished, 1938).
- Lane, Samuel, A Journal for the Years 1739-1803, ed. Charles Lane Hanson, (Concord, New Hampshire: New Hampshire Historical Society, 1937).
- Nelson, Charles, History of Stratham, (1866).
- Tapley, Mrs. James L., Chevy Chase, Maryland, letter to Mrs. Margery Brooke, Newfields, New Hampshire, March 15, 1982.

National Register of Historic Places Inventory—Nomination Form

For NPS use only received date entered

Continuation sheet #8 - GEOGRAPHICAL DATA

Item number 10

Page

Boundary justification:

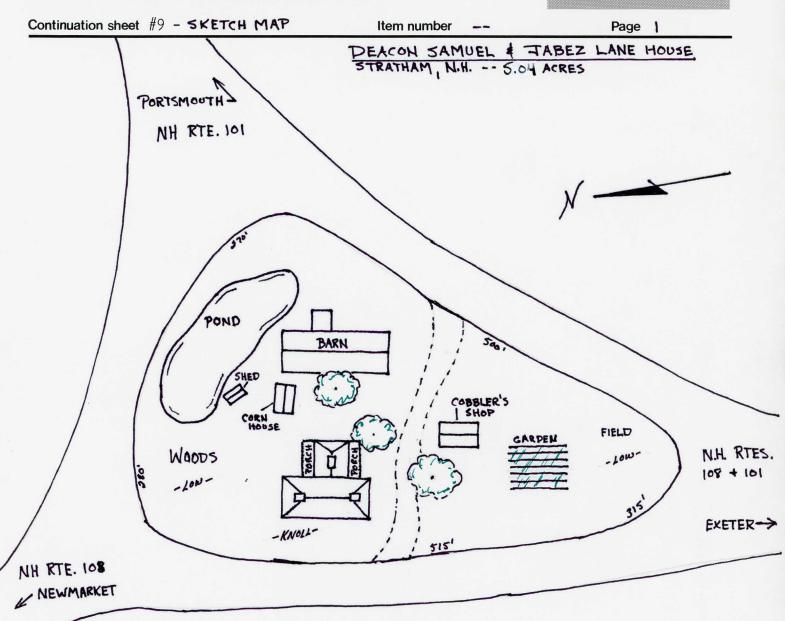
The property associated with the Deacon Samuel and Jabez Lane House is approximately 5 acres. The rounded, triangular plot is bounded on the east by New Hampshire Route 101, west by New Hampshire Route 108, and north by the access road between the two. The parcel is congruent with the tax maps of the Town of Stratham, New Hampshire. The parcel of 5 acres has been isolated by the highway improvements which formed the present traffic rotary of New Hampshire Routes 101 and 108. Today, the Deacon Samuel and Jabez Lane farm complex is an island in the center of the rotary. The island is a microcosm of late 18th century farm life bounded visually and legally by 20the century highways.

ACCOMPANYING DOCUMENTATION:

The photos of the Deacon Samuel and Jabez Lane House are still representative of the site. No changes have taken place since they were taken.

National Register of Historic Places Inventory—Nomination Form

For NPS use only received date entered



ATIONAL REGISTER OF HISTORIC PLACES

tited States Department of the Interior itional Park Service

dates

Substantive Review

Lane, Deacon Samuel and Jabez, Homestead Rockingham County
NEW HAMPSHIRE

	Working No. FEB 25 1983 Fed. Reg. Date: 2-7-84 Date Due: 3/24/83 - 4/11/83 Action: ACCEPT 4/8/8
resubmission nomination by person or local government owner objection	RETURN REJECT REJECT
Substantive Review:	style and residence ated is late 18Th century Recom. / Criteria Accept A+C
Shar mid King industry and 5mg	all Discipline A. Hist
moe ma lang	Date 4.7.83
agricue a.	see continuation sheet
1. Name	
2. Location	will be remark a second to the
3. Classification Cottagery Summership Status Proceed Use Public Acquisition Accessible	
4. Owner of Property	
5. Location of Legal Description	
6. Representation in Existing Surveys	
7. Description	
Condition Check one Check oneexcellentdetendratedunertenedoriginal sitegoodruinsafteredmoved date havunexposed	
summary paragraph completeness	
clarity alterations/integrity	

Significance			·		
Areas of Significance—Chook and justify below					
Re dates Builder-Architect		hanbele of the			
ment of Elgorificance (in one paragraph)				A Transport	
_ summary paragraph					
_ completeness					
clarity applicable criteria					
justification of areas checked					
relating significance to the resource					
context					
relationship of integrity to significance					
justification of exception other					
Major Bibliographical Refere					

1. Form Prepared By					
2. State Historic Preservation	Officer Certifi	cation			
e evaluated algraficance of this property within the state is locs locs					
tale Historic Preservation Officer algneture					
to date					
3. Other					
Maps					
Photographs					
011					
Other					
	nation may be o	lirected to_			
Other Questions concerning this nomin	nation may be o	lirected to _		Phone: 202	



Historic Name: Deacon Samuel and Jabez Lane Homestead

Common Name: Collector's Eye

NR District: n/a

Address: Portsmouth Avenue City/Town/State: Stratham, N.H.

Photographer:

Kathryn M. Kuranda

Negative with:

Rockingham Planning Commission, One Water Street, Exeter, N.H.

Photo Date:

Description:

View east looking at the west elevation (principal facade) of the

Jabez Lane House.

Photographer facing N NE E SE S SW W NW

2/82

Photo Number

of 10



Historic Name:

Deacon Samuel and Jabez Lane Homestead Collector's Eye

Common Name: NR District:

n/a

Address:

Portsmouth Avenue City/Town/State: Stratham, N.H.

Photographer:

Kathryn M. Kuranda

Negative with:

Rockingham Planning Commission, One Water Street, Exeter, N.H.

2/82

Description:

View north looking at south side of ell of Jabez Lane House.

Photographer facing NNE E SE S SW W NW

Photo Date:

Photo Number of 10



Historic Name:

Deacon Samuel and Jabez Lane Homestead

Common Name:

Collector's Eye

NR District:

n/a

Address:

Portsmouth Avenue

City/Town/State:

Stratham, New Hampshire

Photographer:

Kathryn M. Kuranda

Negative with:

Rockingham Planning Commission, One Water Street, Exeter, N.H.

Description:


View east looking at the main stair case, center hall, principal block,

Jabez Lane House.

Photographer facing N NE E SE S SW W NW Photo Date:

2/82

Photo Number 3 of 1



Historic Name:

Deacon Samuel and Jabez Lane Homestead

Common Name:

Collector's Eye

NR District:

n/a

Address: Portsmouth Avenue

City/Town/State: Stratham, New Hampshire

Photographer:

Kathryn M. Kuranda

Negative with:

Rockingham Planning Commission, One Water Street, Exeter, N.H.

Description:

Interior view of first floor, northwest chamber including east wall

fireplace.

Photographer facing N NE E SE S SW W NW

E SE S SW W NW Photo Date:

2/82

Photo Number 4 of 10



Historic Name:

Deacon Samuel and Jabez Lane Homestead

Common Name:

Collector's Eye

NR District:

n/a

Address:

Portsmouth Avenue

City/Town/State: Stratham, New Hampshire

Photographer:

Kathryn M. Kuranda

Negative with:

Rockingham Planning Commission, One Water Street, Exeter, N.H.

Description:

Interior detail, east wall chimney breast, first floor northwest chamber.

Photographer facing N NE E SE S SW W NW

Photo Date:

2/82

Photo Number 5 of /O



Historic Name:

Deacon Samuel and Jabez Lane Homestead

Common Name:

Collector's Eye

NR District:

n/a
Portsmouth Avenue

Address: City/Town/State:

Stratham, New Hampshire

Photographer:

Kathryn M. Kuranda

Negative with:

Rockingham Planning Commission, One Water Street, Exeter, N.H.

Description:

Interior detail of main stair newel and balustrade, center hall,

principal block, Jabez Lane House.

Photographer facing N NE E SE S SW W NW Photo Date:

2/82

Photo Number 6 of



Historic Name: Deacon Samuel and Jabez Lane Homestead

Common Name: Collector's Eye
NR District: n/a

Address: Portsmouth Avenue

City/Town/State: Stratham, New Hampshire

Photographer: Kathryn M. Kuranda

Negative with: Rockingham Planning Commission, One Water Street, Exeter, N.H.

Description: View northeast looking at west and south elevations of the

Photographer facing N NE E SE S SW W NW Photo Date: 2/82 Photo Number of 10



Historic Name:

Deacon Samuel and Jabez Lane Homestead

Common Name:

Collector's Eye

NR District:

n/a
Portsmouth Avenue

City/Town/State:

Address:

Stratham, New Hampshire

Photographer: Ka

Kathryn M. Kuranda

Negative with:

Rockingham Planning Commission, One Water Street, Exeter, N.H.

Description:

View east looking at west elevations of shoemaker's shop and

barn.

Photographer facing N NE E SE S SW W NW Photo Date:

2/82

Photo Number





Historic Name:

Deacon Samuel and Jabez Lane Homestead

Common Name:

Collector's Eye

NR District:

Portsmouth Avenue

Address: City/Town/State:

Stratham, New Hampshire

Photographer:

Kathryn M. Kuranda

Negative with:

Rockingham Planning Commission, One Water Street, Exeter, N.H.

Description:

View east looking at the west elevation of the barn.

Photographer facing N NE ESE S SW W NW Photo Date:

2/82

Photo Number

9 of 10



Historic Name:

Deacon Samuel and Jabez Lane Homestead Collector's Eve

Common Name:

n/a

NR District: Address:

Portsmouth Avenue

City/Town/State:
Photographer:

Stratham, New Hampshire Kathryn M. Kuranda

Negative with:

Rockingham Planning Commission, One Water Street, Exeter, N.H.

Description:

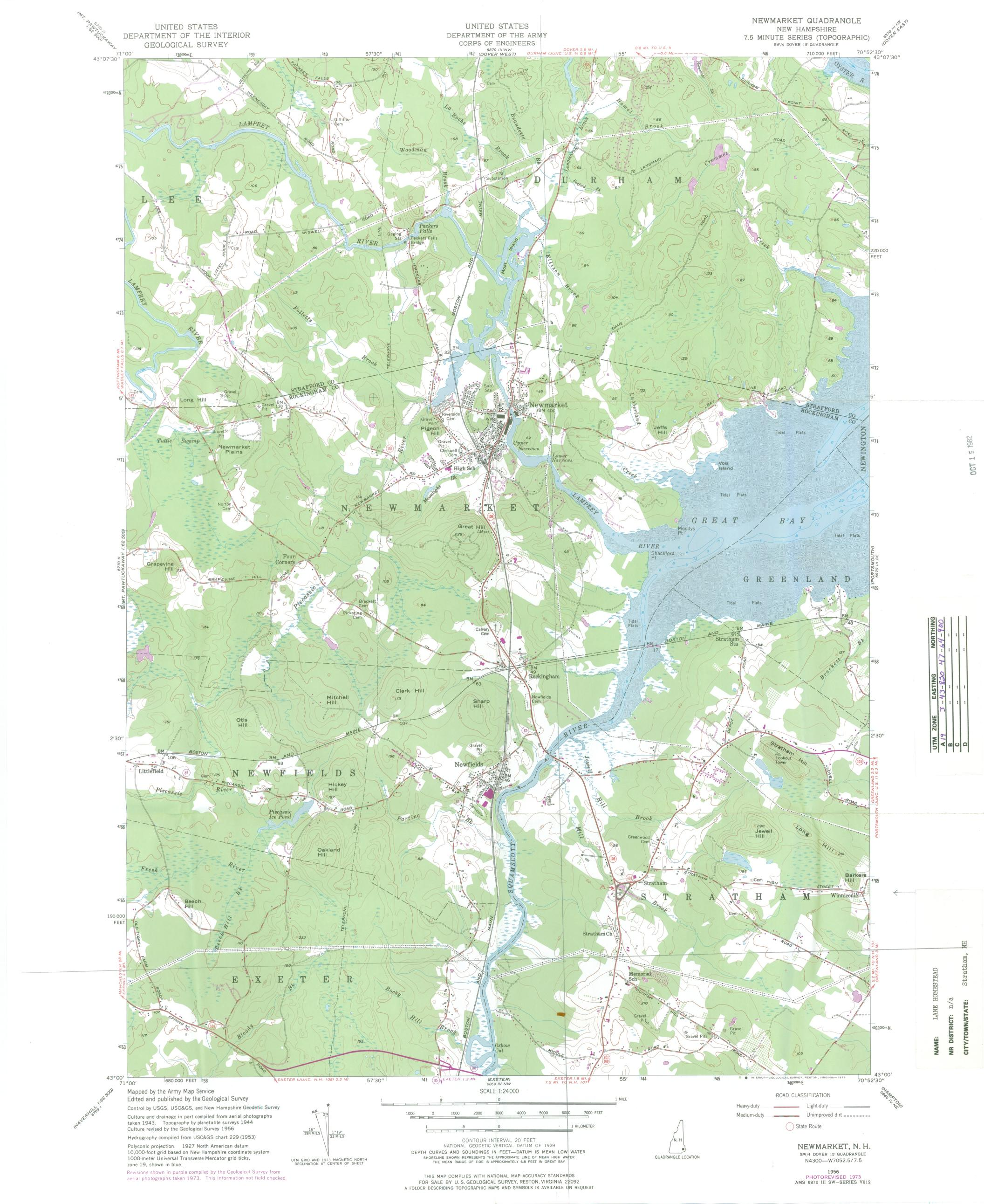
View west looking at south barn elevation and east elevations

of the Shoemaker's Shop and Jabez Lane House.

Photographer facing N NE E SE S SW W NW Photo Date:

2/82

Photo Number 15 of 10



110

NEW HAMPSHIRE DEPARTMENT of RESOURCES and ECONOMIC DEVELOPMENT

GEORGE GILMAN COMMISSIONER

TELEPHONE 603 271-2411

January 31, 1983

Carol Shull, Acting Keeper
National Register of Historic Places
U.S. Department of the Interior
National Park Service
Washington, D.C. 20240

Dear Ms. Shull:

As New Hampshire State Historic Preservation Officer, I am pleased to nominate the following properties to the National Register of Historic Places:

Richmond Community Church/Richmond, NH
Hills House/Hudson, NH
Central Square Historic District/Bristol, NH
Rochester Commercial/Industrial Historic District/Rochester, NH
Deacon Samuel & Jabez Lane Homestead/Stratham, NH
John Crockett House/Stratham, NH
Cornet Thomas Wiggin House/Stratham, NH
Stonyfield Farm/Wilton, NH
Historic Resources of So. Hampton, NH/So. Hampton, NH
Colony's Block/Keene, NH
Ashland Jr. High School/Ashland, NH
Ashland Town Hall/Ashland, NH
Eli Morse Farm/Dublin, NH
First Freewill Baptist Church and Vestry/Ashland, NH

The National Register Inventory-Nomination forms have been reviewed and approved by the State Historic Preservation Review Board. The owners have been notified and any comments received are enclosed.

Sincerely,

George Gilman, Commissioner

NH State Historic Preservation Officer

GG:q

cc: Sandra L. Moyer
Arlene G. McIntyre
David Ruell
Rockingham Planning Commission
Christopher W. Closs
Cynthia Milliken
Anne Fernald Niles